Rancho del Rio Florence, Pinal County, Arizona

Location

The Rancho del Rio property is located at the northeast corner of Dogwood Road and paved E. Diversion Dam Road about 11/2 miles east of Main Street on DiversionDam Road, Town of Florence Arizona.

Rancho del Rio, LLC 177 ± acres Deeded Pinal County APN's

201-26-004D, 201-31-005B, 201-31-004, 301-31-001, 301-31-01007, 201-31-006-03

Acreage, property consists of 177 acres more or less

- Water rights Certificate # 58-112636.0002 for 160 irrigation acres of land. In the Pinal Active Management Area,
- San Carlos Irrigation District

Improvements. Paved access, One Irrigation Well, not in service-PROPERTY IS OFFERED "AS IS"

- Price \$1,200,000
- Terms Cash or negotiable terms to qualified buyer.
 - Flood Zone X, Town of Florence, 040084, Panel 900 of 2575, Pinal County Arizona
 - Utilities: San Carlos Project power, Telephone available.

Contact W.D. McKeon, wdmckeon@swaservices.com or wdmckeonjr@hotmail.com

Southwestern Ag Services, LLC 7254 East Southern Ave Suite 107 Mesa, AZ 85209 Office (480) 539-2671 (602) 228-9676, fax (480) 507-4731 **Steve Pendleton** <u>steve@swaservices.com</u>



Prospective buyers should check all the facts to their satisfaction. The property is subject to prior sale, price change, or withdrawal.

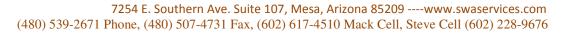
Southwestern Ag Services, LLC

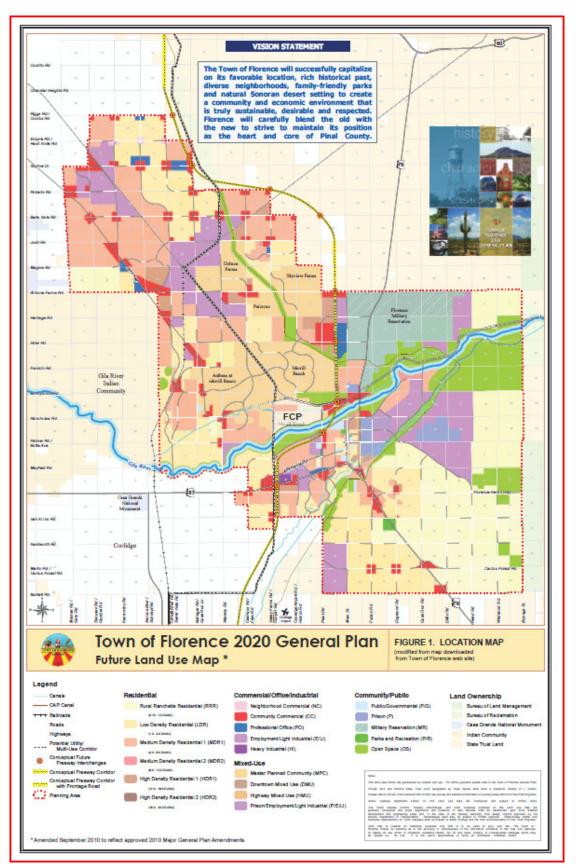
7254 E. Southern Ave. Suite 107, Mesa, Arizona 85209 ----www.swaservices.com (480) 539-2671 Phone, (480) 507-4731 Fax, (602) 617-4510 Mack Cell, Steve Cell (602) 228-9676

*	Constrain Constraint Constrai
The soil surveys that comprise your AOI were mapped Warning: Soil Map may not be valid at this scale. Enlargement of maps beyond the scale of mapping ca misunderstanding of the detail of mapping and accura placement. The maps do not show the small areas of soils that could have been shown at a more detailed s Please rely on the bar scale on each map sheet for ac measurements.	Special L Political Fa
Warning: Soil Map may not be valid at this scale. Enlargement of maps beyond the scale of mapping ca misunderanding of the detail of mapping and accura placement. The maps do not show the small areas of soils that could have been shown at a more detailed s Please rely on the bar scale on each map sheet for ac measurements.	Special L Special L Mater Feat.
Enlargement of maps beyond the scale of mapping ca misunderstanding of the detail of mapping and accura placement. The maps do not show the small areas of soils that could have been shown at a more detailed s Please rely on the bar scale on each map sheet for ac measurements.	Special L Political Fa
misunderstanding of the detail of mapping and accura placement. The maps do not shown the small areas of solis that could have been shown at a more detailed s Please rely on the bar scale on each map sheet for ac measurements.	Political Fe
soils that could have been shown at a more detailed s Please rely on the bar scale on each map sheet for a measurements.	Political Fe
Piease rely on the bar scale on each map sheet for ac measurements.	Political Features Features Features Features Features 2 2 2 2 2 2 2 2 2 2 2 2 2 2 2 2 2 2 2
measurements.	Vater Feature Feature Vater Feature Feature Feature Vater Feature Featur
	Water Feature Transportat
Source of Map. Natural Resources Conservation Service	7 Tama portal
Web Soil Survey URL: http://websoilsurvey.nrcs.usda.gov Coordinate System: UTM Zone 12N NADB3	Transportat
10	₹
the version date(s) listed below.	₹ ₹ 101 1 2 1
	<u> </u>
a	8
Date(s) aerial images were photographed: 6/23/2007	X
The orthophoto or other base map on which the soil lines were commised and dinitized orcharky differs from the hereinound	10
imagery displayed on these maps. As a result, some minor shifting	ot
of map unit boundaries may be evident.	01
	01

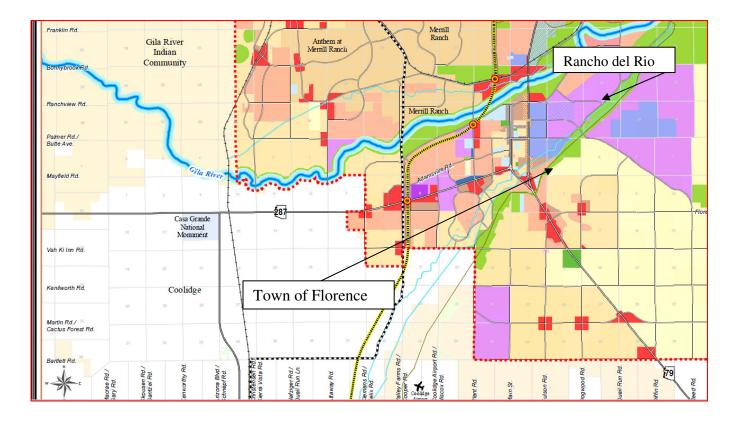


Disclaimer: This information was obtained from sources deemed to be reliable but is not guaranteed by the Broker. Prospective buyers should check all the facts to their satisfaction. The property is subject to prior sale, price change, or withdrawal.

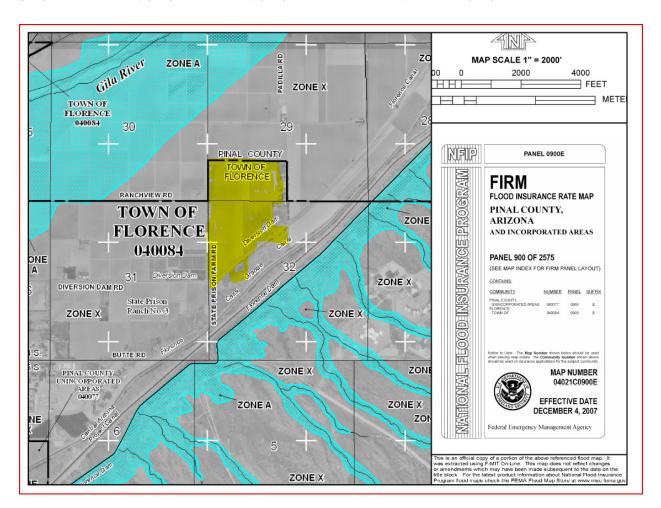




Disclaimer: This information was obtained from sources deemed to be reliable but is not guaranteed by the Broker. Prospective buyers should check all the facts to their satisfaction. The property is subject to prior sale, price change, or withdrawal.



LOCATION MAP



FLOOD MAP